# TARIFFS FOR AIRPORTS AND AIR NAVIGATION SERVICES

#### TARIFS D'AÉROPORTS ET DE SERVICES DE NAVIGATION AÉRIENNE

#### TARIFAS DE AEROPUERTOS Y DE SERVICIOS DE NAVEGACIÓN AÉREA

#### ТАРИФЫ НА УСЛУГИ АЭРОПОРТОВ И АЭРОНАВИГАЦИОННЫХ СЛУЖБ

2014 EDITION — ÉDITION DE 2014 — EDICIÓN DE 2014 — ИЗДАНИЕ 2014 ГОДА



Approved by the Secretary General and published under his authority
Approuvé par le Secrétaire général et publié sous son autorité
Aprobado por el Secretario General y publicado bajo su responsabilidad
Утверждено Генеральным секремарем и опубликовано с его санкции

INTERNATIONAL CIVIL AVIATION ORGANIZATION ORGANISATION DE L'AVIATION CIVILE INTERNATIONALE ORGANIZACIÓN DE AVIACIÓN CIVIL INTERNACIONAL МЕЖДУНАРОДНАЯ ОРГАНИЗАЦИЯ ГРАЖДАНСКОЙ АВИАЦИИ

















#### **ONLINE PRODUCT**

#### ICAO Aeronautical Charges Online

# Switch to online and get easy access to more up-to-date information!


#### **Product Description and Utility**

- Covers aeronautical charges levied in 187 States and Territories
- Aircraft landing/take-off charges
- Lighting charges
- Aircraft parking charges
- Aerobridge charges
- > Passenger service charges
- > Security charges
- > Infrastructure charges
- > Cargo charges
- Hangar charges
- > Fuel charges
- Environmental charges (noise/emissions)
- Air navigation charges (en-route/approach/aerodrome control)

#### **Target Audience**

- Airports financial planning and marketing
- > Airlines route development
- > ANSPs
- Civil aviation authorities (CAAs)
- > Consultants
- > Academics





For information and subscriptions, please visit: http://store1.icao.int/index.php/aeronautical-charges-online-english-online.html













# **NEW ONLINE PRODUCT**ICAO *DATA*+

**Global Comparative Aviation Data** 



#### **Product Description**

**ICAO DATA**\* is a new tool that presents in a dynamic and graphical environment, powered by QlikView, the air transport statistic data collected from its 190 Member States.

The data set which includes **reports from 500 airlines and 700 airports** is the most complete source of aviation traffic and financial information in the industry today. Its historical depth allows analyses to 1980, while its forward-looking forecasting horizon reaches year 2030.

ICAO has long been recognized for the quality of global air traffic statistics and forecast which are now available online.

**ICAO DATA**\* enables users to quickly visualize trends, differences and similarities between air transport data selections and make competitive analyses (benchmarking) more accessible.

The new tool also allows users to bookmark their queries for repeated use in the future and to share them with other users who have access to the new ICAO platform.

#### **Product Utility**

- Provide developing competitive analyses and benchmarking to improve performance;
- Able to follow air carrier and airport traffic data trends on a timely basis;
- Prepare predictions and forecasts make better decisions founded on more credible and precise data;
- Situate data and forecast into an economical perspective:
- Understand industry trends on the key operations of their organizations.

#### **Target Audience**

- ICAO member States CAAs
- Route Planners
- Strategic and Financial Analysts
- Environmental Groups and Associations
- Industry Organizations
- Aviation Consultants
- Air Transport Economists
- Academics and Researchers

#### **Benefits**

- Uniqueness: ICAO gathers some data collections not publically available elsewhere, e.g. the traffic by flight stage (TFS);
- Coverage: ICAO data covers a period over 30 years and enable users to access long historical series and create meaningful forecasts;
- Completeness: ICAO is the only international civil aviation organization that covers all aspects of the industry so users seeking air transport information can find it by accessing a single site;
- Quality: ICAO data have been collected following internationally agreed norms and validated on a government level as provided by ICAO Member States;
- Credibility: ICAO has long been recognized as impartial and respected source of air traffic statistics and forecast;
- Accessibility: ICAO data is presented in a new dynamic web based platform with user-friendly interface that is accessible 24/7 and that provides downloadable reports.

#### **Product Modules**

M1: Air Carriers Traffic (ACT)

M2: Traffic by Flight Stage (TFS)

M3: Air Carrier Finances (ACF)

M4: Airport Traffic (AT)\*

M5: On-Flight Origin and Destination (OFOD)\*

M6: Air Carrier Fleet and Personnel (ACFP)\*

\*Modules not currently available. Expected release in 2012.

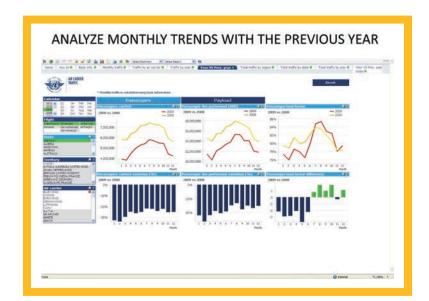
#### **Product Levels**

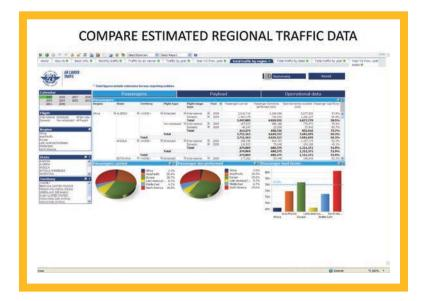
LEVEL 1: ICAO Member States and Staff

LEVEL 2: User LEVEL 3: Pro

# **NEW ONLINE PRODUCT**ICAO *DATA*+

**Global Comparative Aviation Data** 






For more information and subscriptions, please visit:

http://www.icao.int/dataplus
or e-mail us at: Sales@icao.int













# **NEW PUBLICATION**

# Global Air Transport Outlook to 2030

and trends to 2040



#### **Product Description**

The new ICAO Global Air Transport Outlook to 2030 (GATO) summarizes the latest and most expansive passenger and freight traffic forecasts ever produced by ICAO. Designed to help regulators and the aviation industry respond to evolving passenger and shipper needs over the next 20 years, the publication also includes forecasts of corresponding aircraft movements and extended global forecasts of passenger and freight traffic to 2040 in support of greenhouse gas emissions analyses. This unique document benefits from an expanded system of routes and more sophisticated econometrics techniques, the worldwide expertise of ICAO and the extensive data provided by ICAO's Member States; in short, the most advanced techniques and the timeliest information.

#### **Product Utility**

ICAO forecasts have considered many divergent and opposing viewpoints and, while they readily confirm the present optimism of airlines and aircraft manufacturers, they are, in every way, balanced, independent, comprehensive and objective. Although the forecasts themselves receive the major emphasis of this document, it further contains, various market trends and analyses, taking into account economic growth, technological change, market liberalization, the growth of low cost carriers, airport congestion and oil prices, amongst others. Finally, the GATO examines the major factors that promote or impede the growth of civil aviation and how they influence the resulting forecasts.


#### **Target Audience**

The *GATO* is addressed primarily to strategic decision-makers from civil aviation administrations, international organizations, and the industry who need to understand the trends that will be affecting the world commercial aviation growth in the next two decades and beyond. It is also a reliable reference material for personnel of civil aviation administrations, airline planners, planners of airports and air navigation services and others actively engaged in practical forecasting work. Finally, aviation consultants and academics may find it useful for their research and planning assignments.

## **NEW PUBLICATION**

## Global Air Transport Outlook to 2030

and trends to 2040



For more information and purchases, please visit:

www.icao.int/store

or contact Mr. Mihail Peytchev at:

Telephone:

+1 514.954.8219 ext. 7763

Email: mpeytchev@icao.int



# TARIFFS FOR AIRPORTS AND AIR NAVIGATION SERVICES

#### TARIFS D'AÉROPORTS ET DE SERVICES DE NAVIGATION AÉRIENNE

#### TARIFAS DE AEROPUERTOS Y DE SERVICIOS DE NAVEGACIÓN AÉREA

#### ТАРИФЫ НА УСЛУГИ АЭРОПОРТОВ И АЭРОНАВИГАЦИОННЫХ СЛУЖБ

2014 EDITION — ÉDITION DE 2014 — EDICIÓN DE 2014 — ИЗДАНИЕ 2014 ГОДА



Approved by the Secretary General and published under his authority
Approuvé par le Secrétaire général et publié sous son autorité
Aprobado por el Secretario General y publicado bajo su responsabilidad
Утверждено Генеральным секремарем и опубликовано с его санкции

INTERNATIONAL CIVIL AVIATION ORGANIZATION ORGANISATION DE L'AVIATION CIVILE INTERNATIONALE ORGANIZACIÓN DE AVIACIÓN CIVIL INTERNACIONAL МЕЖДУНАРОДНАЯ ОРГАНИЗАЦИЯ ГРАЖДАНСКОЙ АВИАЦИИ

The designations employed and the presentation of the material in this publication do not imply the expression of any opinion whatsoever on the part of ICAO concerning the legal status of any country, territory, city or area or of its authorities, or concerning the delimitation of its frontiers or boundaries.

Les appellations employées dans cette publication et la présentation des données qui y figurent n'impliquent de la part de l'OACI aucune prise de position quant au statut juridique des pays, territoires, villes ou zones, ou de leurs autorités, ni quant au tracé de leurs frontières ou limites.

Las denominaciones empleadas en esta publicación y la forma en que aparecen presentados los datos que contiene no implican, de parte de la OACI, juicio alguno sobre la condición jurídica de ninguno de los países, territorios, ciudades o áreas, o de sus autoridades, ni respecto de la delimitación de sus fronteras o límites.

Употребляемые в данной публикации обозначения и подача материала никоим образом не означают выражение каких-либо мнений со стороны ИКАО относительно юридического статуса какой-либо страны, территории, города или района, или их властей, или же делимитации их границ или разграничительных линий.

